Presenting an interactive database of environmental justice conflicts across Coastal CA

Patterns of distribution, community mobilization and actor networks

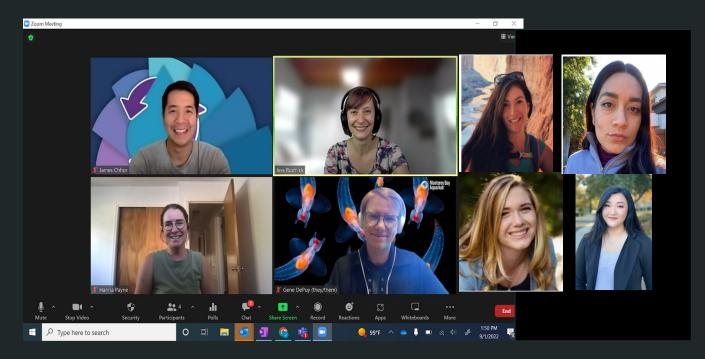
Jack DePuy Contractor, Kelpful gdepuy@ucsd.edu

Jessica Rudnick Social Science Extension Specialist California Sea Grant, University of California San Diego jrudnick@ucsd.edu



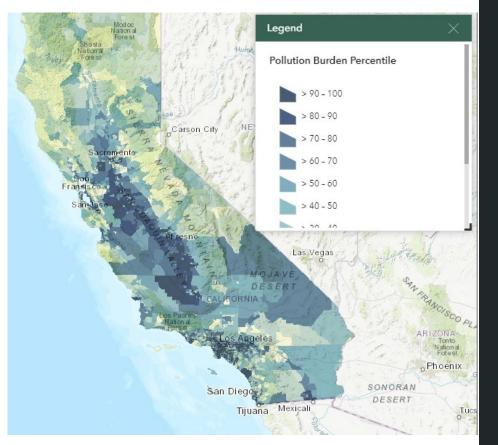


Research Team:



Research Support:





Cumulative Environmental Burden (CalEnviroScreen 4.0)

Overview

- 1. Brief background on EJ movement & research gap
- 2. EJ Conflicts Database
- 3. Emerging patterns of injustice
 - Distribution of conflicts
 - Actor networks
 - Strate gies
- 4. Next steps

Brief background

EJ Research Gap



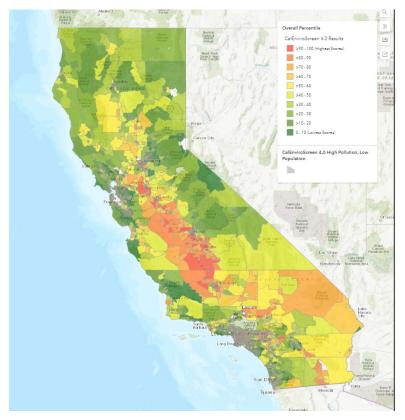
Power plant in Long Beach, CA (Photo: J Rudnick)

Environmental Justice (EJ) 101

- Wide evidence of structurally disempowered and oppressed communities experiencing:
 - Disproportionate exposure to environmental harms and lack of access to environmental goods
 - Underrepresentation in environmental decision-making processes
 - Lack of acknowledgement and reparations for centuries of harm

(Bullard et al. 2008; Mohai, Pellow, and Roberts, 2009; Schlosberg & Collins 2014)

• Community-led EJ movement and resistance to extractive projects is strong



Cumulative Pollution Burden across CA (CalEnviroScreen 4.0)

California EJ Movement

United Farm Workers 1960s


Los Angeles Cimes f CALIFORNI Cxnard residents are fighting slag heaps, power plants and oil fields that mar the town's beaches **PROTECT JURISTAC** BOYCOT **NO QUARRY ON MUTSUN SACRED GROUNDS** CALIFORNI GRAPE FARM WORKERS GRAPES ting station at Mandalay Reach in Oxnand. (Mixing J.) Monterey Coastkeeper sues County Water Resources Agency over farming pollution. Aggro Action Over 400 Join Rally for Juristac in Spleck recen $\langle \rangle$ This Week In Prin op Storie

Current community-led EJ campaigns in CA

Diablo Canyon Nuclear Power Plant protest (Photos: NYT)

EJ Conflicts Database

Illuminating patterns in EJ conflicts across the state

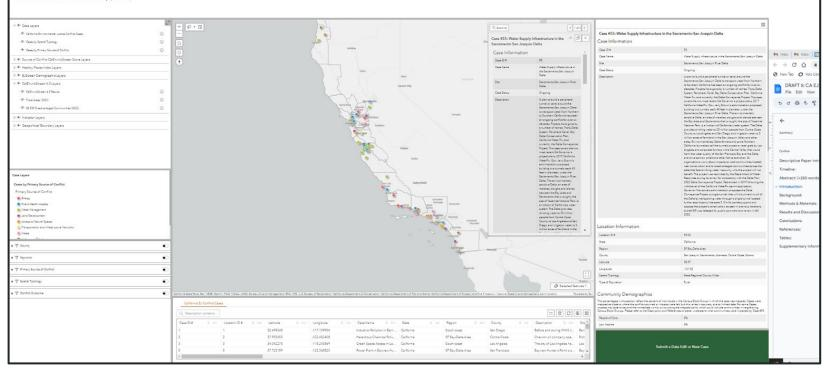


Port of Los Angeles, CA (Photo: J. Rudnick)

Open-access, interactive database of EJ conflicts

About and Resources

California EJ Conflicts Interactive Map (DRAFT)



https://experience.arcgis.com/experience/25fcb324e8694b28a0e90c03bbe4ce12/page/Home/?data_id=dataSource_1-184c596ce4c-layer-44-184e42bb2e7-layer-47%3A47

Collecting and cataloguing EJ conflicts



Research questions

- 1. How are EJ conflicts distributed across the California coastal landscape, across communities, and across different resource types?
- 1. What EJ organizations, government entities, and industry/ private actors are involved in these conflicts? How are these actor-networks organized across conflicts?
- 1. What mobilization strategies are most commonly employed by EJ and extractive actors?



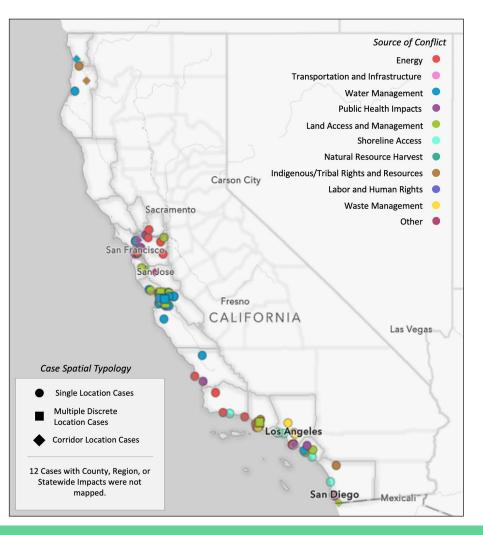
Emerging patterns of injustice

Conflict distribution, networks, & strategies

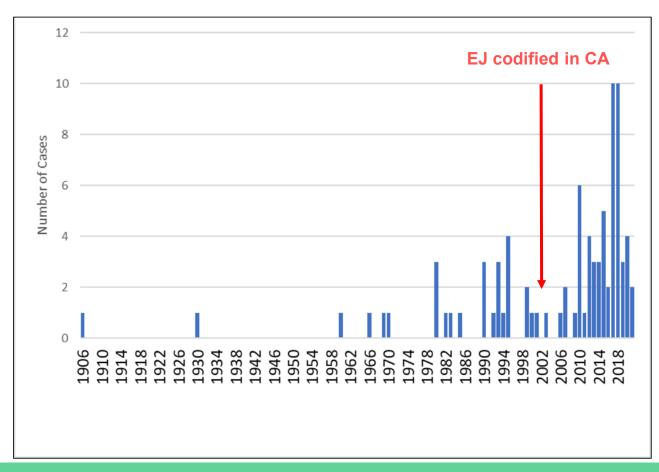
Dense oil field in Kern County, CA (Photo: J. Rudnick)

Conflicts are concentrated in population-dense regions

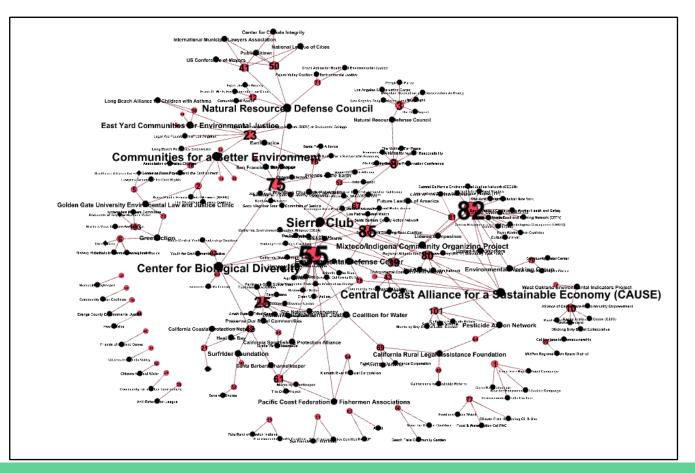
- 87 cases across 19 coastal counties
- Geographic breakdown
 - North coast: 4 (5%)
 - SF Bay Area: 23 (27%)
 - Central coast: 33 (38%)
 - South coast: 24 (28%)
 - State wide : 2 (2%)
- Populations impacted:
 - Urban=43 (50%)
 - Rural=31 (36%)
 - Suburban =11 (13%)



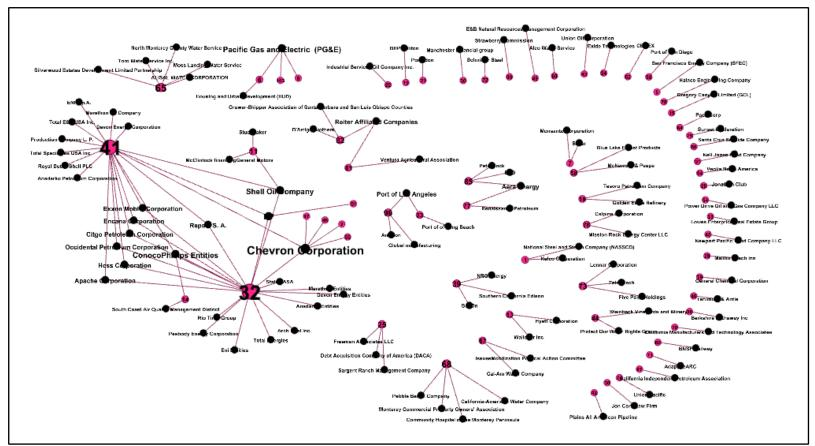
EJ conflicts become more visible after EJ defined in CA statute



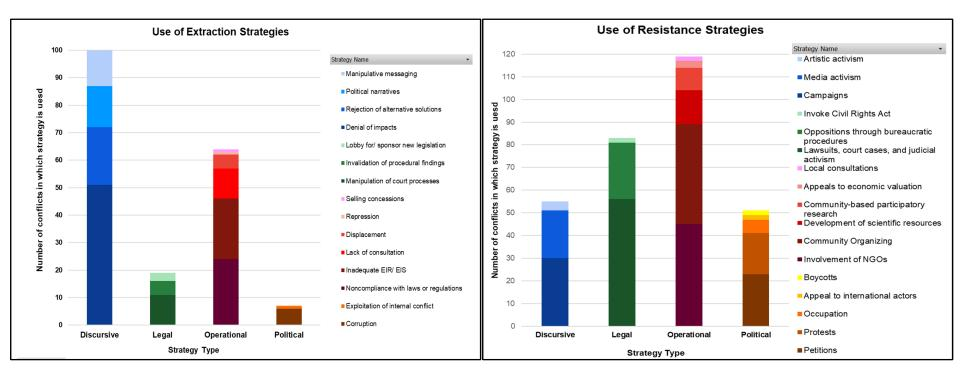
EJ actor network



Extractive activities actor network



Mobilization strategies



Conflict outcomes

- 16 on-going (18%)

10% (n=7) no EJ success 28% (n=20) compromise reached 35% (n=25) harmful activity stopped 27% (n=19) remediation, mitigation, or reparation payments

EJ successes took different forms:

- Permit amended to account for EJ impacts
- Permit denied
- Project withdrawn
- Construction/ operations halted
- Changed regulations for more protection
- Polluter pays fines/ penalties/ cost of damages or clean up
- Other legal wins
- Community repossessed land





Amah Mutsun oppose gravel mining through protests (top) and opposition to bureaucratic procedure (bottom) (Photos: protectjuristac.org)

Looking forward

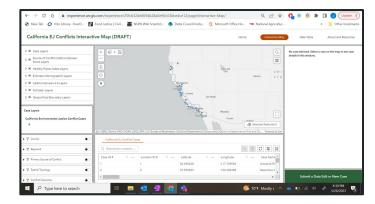


Climate protest Oakland, CA (Photo: CCEJA)

Where do we go from here?

- Continue EJ expert review of database
- Fall 2023 workshop
- Public launch of database
- Continual updating and adding to repository
- Continued & more sophisticated analyses of cases across CA and other regions

Collaborate with us!





Thank you

Jack DePuy gdepuy@ucsd.edu

Jessica Rudnick jrudnick@ucsd.edu



Protesting Puente power plant proposed for Oxnard, CA (Photo: CAUSE)